

Journal of Animal Diversity

Volume 3, Issue 3 (2021)

Online ISSN 2676-685X

Research Article

http://dx.doi.org/10.52547/JAD.2021.3.3.6

Terrestrial vertebrates in modified landscapes in northeastern Mindanao, **Philippines**

Ma. Niña Regina M. Quibod^{1,2*0}, Kit Neil L. Alcantara^{2,30}, Nicole A. Bechayda²⁰ Christian Jay C. Estropia²⁰, Jonathan B. Guntinas²⁰, Mohammad Asar H. Obin^{2,40}, Ryan M. Raymundo²⁰, Emmanuel P. Soniega²⁰

¹Community Ecology and Conservation Group, Center for Integrative Conservation, Xishuangbanna Tropical Botanical Garden, Chinese Academy of Sciences, Menglun, Mengla, Yunnan 666303 China ²Biology Department, Adamson University, 900 San Marcelino Street, Ermita, Manila 1000 Philippines ³Biology Department, College of Science, De La Salle University, 2401 Taft Avenue, Malate, Manila 1004 Philippines ⁴Seaweed Research and Development Center, Mindanao State University, Tawi-Tawi College of Technology and Oceanography, Sanga-Sanga, Bongao, Tawi-Tawi 7500 Philippines *Corresponding author^{\[\]}: mquibod@gmail.com

Abstract

Dinagat Islands hold most of the mineral deposits in the Philippines and have been among the largest mining contributors in the country since 1939. Aside from a massive mining industry, logging is also intensive in this group of islands potentially imperiling its remaining biodiversity. This study primarily aims to determine the species composition of terrestrial vertebrates (amphibians, reptiles, birds, mammals) in two study areas categorized as modified habitats (mining area and logging area) in the Dinagat Islands. These wildlife species are important bio-indicators as they show sensitivity of the species to anthropogenic disturbances. Suitable field survey methods were conducted for the taxa established and a quantitative analysis was performed to determine the diversity and similarity of the species between the study areas. A total of 65 species were identified in the two study areas: 33 species were Published online: 30 September 2021 exclusively identified in the mining area, 49 species were exclusively identified in the logging area, and 17 species were found in both study areas. It should be noted that among the 65 species, 41 species are either endemic to Mindanao and/or the Philippines, and two species were endemic to Dinagat Islands. This study also recorded the newly described coral snake endemic to the island, Calliophis salitan Brown, Smart, Leviton and Smith. This study indicates that although Dinagat Islands is modified by anthropogenic activities, the terrestrial vertebrate species are thriving. Intensive survey in other modified habitats in Dinagat Islands is the next-step forward to take into account existing wildlife to improve conservation decisions, planning and management on the islands.

Key words: Anthropogenic disturbances, amphibians, birds, Dinagat Islands, logging, mammals, mining, reptiles

Introduction

Received: 5 April 2021

Accepted: 7 August 2021

Mining and logging have been among the major causes of biodiversity loss in tropical East Asia, including the Philippines (Catibog-Sinha and Heaney, 2006; Corlett, 2019). Though these activities undeniably imperil the biodiversity, there are laws regulating these activities in the Philippines as they contribute substantial revenue to the country's Gross Domestic Product (GDP), and provide direct and indirect opportunities for local communities (Miranda et al., 2003; Forest Management Bureau, 2013).

The Philippines is among the countries in the world that are rapidly losing their forest habitats (Chakravarty et al., 2012; Corlett, 2019), from 17 million hectares in 1934 to three million hectares in 2003, an approximately 82%

decline, mainly due to logging and mining activities (Lasco et al., 2001; Chakravarty et al., 2012). Additionally, a total of 529,675 hectares has been removed from the Philippines' forested areas from 2001–2012, with a 2.69% annual deforestation rate (Apan et al., 2017). About 93% of the primary forest cover in the Philippines has been removed, one of the tragic cases of deforestation in the Southeast Asian region (Hughes, 2017).

Dinagat Islands is one of the key conservation sites in the Philippines. It is, however, in serious need for protection against the negative environmental impacts of mining and logging activities (Haribon Foundation, 2004; Lillo et al., 2019). The Presidential Proclamation No. 391 of 1939 declared Dinagat Islands as a mineral reserve, due to its rich metallic and non-metallic mineral resources (Nakagawa and Franco, 1995), which encouraged mining applicants to explore, utilize, and quarry large areas of Dinagat Islands. As of the latest information, there are 19 mining companies with approved Mineral Production Sharing Agreements (MPSA) operating in Dinagat Islands extracting silver, nickel, copper, chromite, limestone, and silica (Lillo and Fernando, 2017). Logging was at its peak in the island in the 1960s to 1970s, further reducing the remaining forests (Haribon Foundation, 2004).

Dinagat Islands is part of the Greater Mindanao Faunal Region which represents a large number of endemic species (Heaney and Rabor, 1982); but, the island itself is considered a distinct sub-centre of species endemism, with a great number of endemic species in a small land area (Haribon Foundation, 2004). With a land area of approximately 80,212 hectares, Dinagat Islands has a high level of endemism for both plants and animal species compared to larger islands in the country (Heaney and Rabor, 1982; Ross and Lazell, 1990; Haribon Foundation, 2004; Villanueva, 2010; Řeháková et al., 2015; Sanguila et al., 2016; Brown et al., 2018; Lillo et al., 2019). Notable species that are endemic to Dinagat Islands are Madhuca lanceolate (Plantae: Sapotaceae), Gomphandra dinagatensis (Plantae: Stemonuraceae), Risiocnemis calceata (Animalia: Odonata, Hämäläinen), Podogymnura aureospinula Heaney and Morgan (Animalia: Mammalia), and the newly described coralsnake Calliophis salitan Brown, Smart, Leviton and Smith (Animalia: Reptilia).

Surveys in Dinagat Islands has been focused in the protected areas of Mts. Kambinliw and Redondo, which are recognized both as an Important Bird Area and Key Biodiversity Area (Mallari et al., 2000; Ambal et al., 2012); however, to our knowledge, no surveys have been conducted in areas which are heavily modified by logging and mining. Although a number of biodiversity surveys have been conducted by mining companies to comply with the Environmental Impact Assessment (EIA) requirement, the data of these surveys remain inaccessible to the public or are considered as gray literatures. Thus, this study was initiated, to determine the species composition of terrestrial vertebrate fauna (amphibians, reptiles, birds,

terrestrial vertebrate fauna (amphibians, reptiles, birds, and mammals) in a mining area and logging area in Dinagat Islands. We also intend to provide information on the ecological values (i.e., species richness, relative abundance, distribution range, endemicity and conservation status) of the terrestrial vertebrate fauna in the two modified areas in order to have a scientificallybacked management recommendations for the conservation of terrestrial species in the island.

Material and Methods

Study area and general habitat assessment

We surveyed two locations in Basilisa, Dinagat Islands (Fig. 1). The first location is Mt. Arayat (logging area: Arayat thereafter). Arayat (10°07'29.94" N, 125°37'0.96" E; 500 m a.s.l.) is a mountain located between the municipalities of Basilisa and Libjo in Dinagat Islands with an elevation of less than 500 m above sea level, under the jurisdiction of Barangay Rita Glenda. It is a secondary lowland forest situated on the lateritic terrain of the area dominated by Antidesma bunius, Artocarpus blancoi, Macaranga tanarius, Parashorea malaanonan, and Xanthostemon verdugonianus. Some parts of the mountain are still believed to be untouched and protected because it is considered as a local community watershed; however, the majority of the region was heavily logged for hard-wood timber.

The second location was Edera Mining Site Parcel 2B Pit 9 (mining area: Edera hereafter). Edera (10°06'29.52" N, 125°33'38.34" E; 250 m a.s.l.) is a chromite-nickel mining managed by the AAM-PHIL Natural Resources Exploration and Development Corp located in Sitio Sandayong, Barangay, Edera has an elevation of less than 250 m above sea level with fruit trees (i.e. *Artocarpus heterophyllus, Cocos nucifera*, and *Mangifera indica*) planted at the edges of the slopes. The area was given an Environmental Compliance Certificate in 2009, and started operation and extraction of resources in 2011. Currently, it is on preparation for the decommissioning or closure stage.

Prior to the surveys, we initially coordinated with the local government unit to execute a site reconnaissance to select the best location to conduct the survey. The selection of study areas is primarily based on the observed degree of disturbance in the area. General habitat descriptions for each of the sampling areas were also undertaken prior to the start of the actual field surveys. We used a GPS device to record the coordinates, an LCD temperature-humidity meter to record the temperature and humidity, and a light meter to determine light intensity and habitat openness.

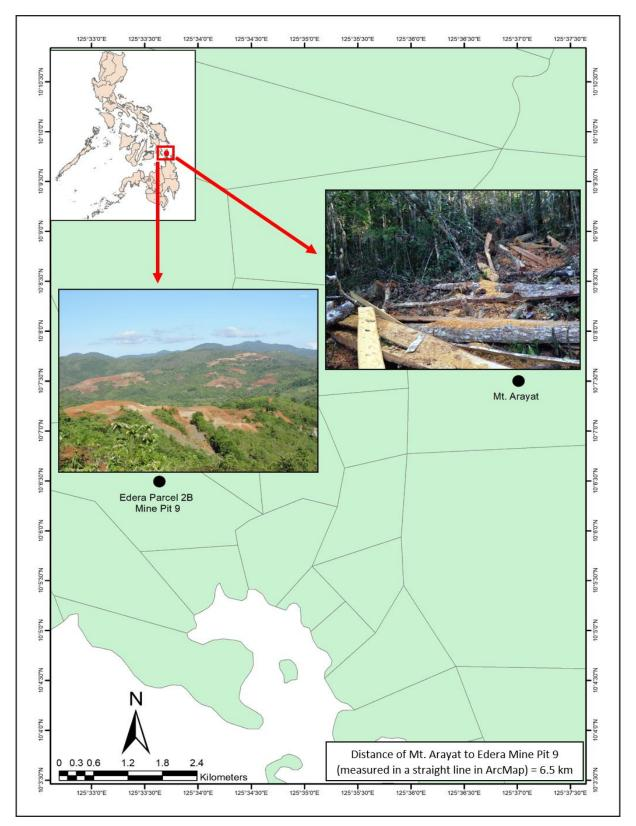


Figure 1: Location of the study areas in Dinagat Islands (Mindanao: Philippines) and corresponding photos of the modification observed in the areas. Map created using the Free and Open Source QGIS.

Species survey

The species surveys encompassed four groups of vertebrate species including amphibians, reptiles, birds, and mammals. Identification of captured and/or

observed individual species were ascertained through the aid of published books, field guides and diagnostic keys by Alcala (1986), Alcala and Brown (1998), Ingle and Heaney (1992), Heaney et al. (1998), Kennedy et al. (2000), and Sanguila et al. (2016), among the few to mention. Due to limited financial resources, we only conducted a rapid assessment where each study area was surveyed for three days and two nights, between the months of April and May in 2017, which is dry season in the country.

Amphibians and reptiles were recorded mainly through strip transect sampling and opportunistic catching. The surveys were conducted twice a day between 0700 to 0900 and 1500 to 1700, where amphibians and reptiles usually bask. We also checked suspected microhabitats like rotten logs, streams, and leaf litters, for possible presence of amphibians and reptiles. In addition, we employed pitfall traps and drift fence in strategic locations for three days and two nights to capture the ground-dwelling and leaf-thriving species.

The bird transect survey was conducted by walking through existing trails (e.g., approximately 1.5 to 2.0 km) within the study areas at a pace of 250 m/15 minutes (method modified from Bibby et al., 1998). Bird species were identified visually and if possible, birds call recognition. If feeding flocks were encountered in the transect line, more observation time was given to ascertain identities of individual birds. The transect walks was performed for three days between 0600 to 0900 and 1500 to 1700, where birds are most active. The species and number of individual birds seen and/or heard were recorded. In addition to the transect walk method, four 12 m mist-nets (standard length used for surveys) were set to capture nocturnal and cryptic bird species (method modified from Bibby et al., 1998). The mist nets were left open for 24 hours for three days and two nights. Mist nets were checked for possible netted individuals every two hours from 0600 to 1600.

We utilized the same mist-nets for birds to capture bats (volant mammals). Mist-nets were left overnight for three nights and were checked early in the morning. For nonvolant mammals (i.e., rodents, shrews, primates), fabricated cage traps were used to capture and record the species existing in the area. Fifty fabricated cage traps baited with roasted coconut mixed with peanut butter were set and positioned 5 m apart along possible runways, near burrow entrances, beside tree buttresses, root tangles, rotten logs, and other areas suspected to possibly capture these species.

A profile of species recorded in the two study areas were created by taking note on their residency status, general population trend, conservation status from the latest IUCN (2021) assessment and Philippine RA 9147 DAO-2005, and if they are generalist or specialist species.

Upon capture, photographs of the individuals were taken and released to aid in confirmatory identification of the species. A maximum of five individuals for each species in each survey sites as indicated in the Gratuitous Permit given by DENR Region XII (R13-2016-005). All voucher specimens were deposited in the Philippine National Museum – National Museum of Natural History (PNM-NMNH).

Data analysis

The Shannon-Weiner Diversity Index (H' and Hmax) (Magurran, 1988) was generated using the species richness and relative abundance information. The species dominance (D) and evenness (e) in the area were also computed (Magurran, 1988). To demonstrate if there is an overall difference in the diversity between Arayat and Edera, we computed the Kruskal-Wallis H test. All analyses were made using Paleontological Statistics 4.02 (PAST) Software Package for Education and Data Analysis (Hammer et al., 2001).

Results and Discussion

General profile of terrestrial vertebrates recorded in Arayat and Edera

A total of 65 species was identified in the both study areas surveyed in Dinagat Islands, of which eight are amphibians (12.3%), seven are reptiles (10.8%), 35 are birds (53.9%), and 15 are mammals (23.1%) (see Table 1 for the details of the species). Table 1 shows the number of species recorded for each group in each study area. Of the 65 species, 17 species (26.2%) are similar in the two study areas. In addition to the species richness, we recorded a total of 138 individuals in Arayat and 293 individuals in Edera. Few notable species were photographed and shown in Fig. 2.

We recorded 41 endemic species (63%) among the 65 total species recorded in this study (Fig. 3). There are three amphibians, four reptiles, 16 birds, and seven mammals or a total of 30 species that are endemic to the Philippine archipelago (73.2%). A total of nine species (22%) are endemic to the Greater Mindanao Faunal region, which includes two amphibians, one reptile, four birds, and two mammals. Two species (4.9%) endemic to Dinagat Islands were recorded: the Dinagat Islands Banded Coral Snake (*Calliophis salitan*) and Dinagat Gymnure (*Podogymnura aureospinula*). No introduced or invasive species were observed in the study areas during the survey.

Most species (31 out of 65=47.7%) recorded have a stable population status based on the IUCN (2021). However, a large number (n= 21) is also decreasing (32.4%). There are two species (3.1%) that are believed to have an increasing number despite the disturbances: the Mindanao Flying Lizard (*Draco cyanopterus* Peters) and the Yellow-vented Bulbul (*Pycnonotus goiavier* Scopoli), based on the IUCN (2021).

Table 1: Number of species recorded in the two

 study areas: Mt. Arayat and Edera Mining Sites in

 Dinagat Islands, Mindanao, Philippines.

| Taxon | Heavily logged area (Arayat) | Mining area (Edera) | | |
|------------|---------------------------------|------------------------|--|--|
| Amphibians | 8 | 2 | | |
| Reptiles | 7 | 0 | | |
| Birds | 23 | 24 | | |
| Mammals | 11 | 7 | | |
| Total | 49 | 33 | | |




Figure 2: Some of the species recorded in Dinagat Islands during the survey: (A) Mindanao Horned-frog (*Megophrys stejnegeri* Taylor), (B) Dinagat Islands Banded Coral Snake (*Calliophis salitan*), (C) Mindanao Hornbill (*Penelopides affinis* Tweeddale), (D) Philippine Tarsier (*Tarsius syrichta* Linnaeus). Photos captured on-site during the survey by MNRMQ.

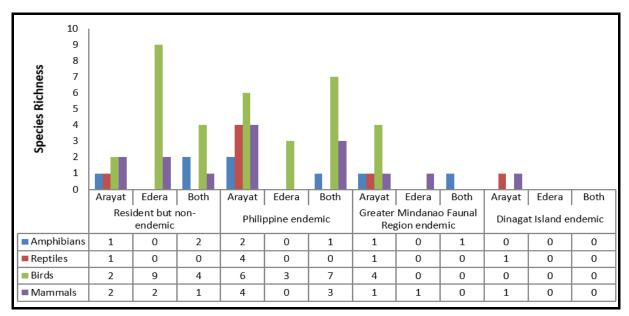


Figure 3: Residency status of the species recorded in the study areas in Dinagat Islands, Mindanao, Philippines.

Based on the IUCN (2021) conservation status of the species, most of the species (n= 52) are classified as Least Concern (LC) (80%). There are 10 species classified as threatened in different extents: six species (9.2%) classified as near-threatened (NT), two are vulnerable (V), and two are endangered (E): the Mindanao hornbill *Penelopedes affinis* and Dinagat gymnure *Podogymnura aureospinula*. There are two species (3.1%) which were not assessed yet and has no data in the IUCN database (NE): Dinagat Islands Banded Coralsnake *Calliophis salitan* and the skink *Sphenomorphus variegatus* Peters.

Based on the local Philippine RA 9147 DAO-2005 listing of endangered species, five species (7.7%) were classified as threatened in various degrees: one near-threatened: the Mindanao Fanged Frog *Limnonectes magnus* Stejneger; three species were listed as vulnerable: the Northern Rufous Hornbill *Bucerus hydrocorax* Linnaeus, Writhed Hornbill *Rhabdotorrhinus leucocephalus* Vieillot, and Little Slaty Flycatcher *Ficedula basilanica* Sharpe; and one endangered species: the Mindanao Hornbill *Penelopides affinis*, which are all endemic species. All the rest of the species (n= 60 or 92.3%) were not listed as endangered under Philippine RA 9147 DAO-2005.

A total of 47 generalist species (72.3%) and 17 specialist species (26.2%) were recorded. One species (1.5%), the Dinagat Islands Banded Coralsnake *Calliophis salitan*, is not specified as it has only been recognized recently.

In addition to the diversity indices, the species rarefaction is ploted to see the rarity of species in the two study areas (Fig. 4). It shows that the species curve in Edera is flattening, while species richness in Arayat is still increasing. Given more time to do the sampling, more species will be recorded in the Arayat study area. Although the importance of rapid biodiversity surveys should also not be overlooked as they address the lack of baseline biodiversity information (Tanalgo et al., 2019), especially in critical areas such as Arayat and Edera.

Diversity indices between disturbed landscapes

The computations made showed that Arayat (H'= 3.571) is relatively more diverse compared to the Edera (H'= 2.576), with more dominant species in the latter (Edera D= 0.122) compared to the former (Arayat D= 0.038), while species are more evenly distributed in Arayat (e= 0.726) than Edera (e= 0.399). The Glossy Swiftlet (*Collocalia esculenta* Linnaeus) and Large-billed Crow (*Corvus macrorhynchos* Wagler) dominated the two study areas; although, more individuals were recorded in Edera compared to Arayat. However, despite the noticeable differences in the computed diversity indices between the two study areas, Kruskal-Wallis test showed that there are no significant differences in the diversities between Arayat and Edera (H[chi²]= 2.256; H_c[tie corrected]=2.418; p= 0.1199).

Impacts of logging to terrestrial vertebrates

Although heavily disturbed by logging, Arayat still collectively recorded 49 species, compared to the 33

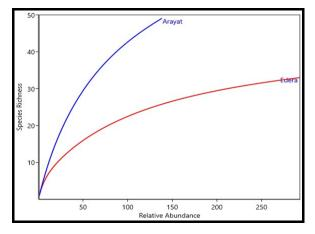


Figure 4: Rarefaction curve of species richness versus relative abundance in the study areas in Dinagat Islands generated using PAST 4.02.

species recorded in Edera (number including the 17 species (26.2%) common in both areas). Excluding the common species recorded in the two study areas, Arayat has exclusively recorded 32 species (49.2%) while Edera has exclusively recorded 16 species (24.6%).

Among the 49 species overall recorded in Arayat, there were 25 endemics that were recorded only in Arayat; in addition, there were 12 endemic species recorded in both Arayat and Edera, making a total of 37 endemic species, or 75.5% of the recorded species in Arayat are endemics. We regard that the presence of a locally protected watershed near the study area and Arayat being a secondary growth forest could have provided a suitable habitat to these highly specialist endemic species.

Logging in Arayat is an example of selective logging, where only specified species, type, and age are being harvested (Catibog-Sinha and Heaney, 2006), which has different practice compared to "legal" or permitted logging, "low impact" logging, and "illegal" logging for high-value timber (Hughes, 2017). Although, as observed and reported, even the selective logging in the island is still illegal as no permit is given to harvesters (Caballero, pers. comm.). The main reason for selective logging varies from locations, and in Dinagat Islands, it is for timber. Dinagat Islands is rich in hard-wood species such as Xanthostemon verdugonianus ("mangkono"), Shorea astylosa ("yakal"), Shorea contorta (white lauan), to name a few (Lillo et al., 2019), which are in-demand timber materials (Haribon Foundation, 2004).

Although a number of studies showed that logging greatly affects and change species composition and decrease the richness due to habitat changes; several studies have revealed that selective logging has limited effects across a range of taxa (Hill and Hamer, 2004; Berry et al., 2010; Edwards et al., 2010), which could be the reason why there are still important species thriving in Arayat despite being heavily logged. Nonetheless, if the selective logging

continues, the quality of the forest will worsen, causing fewer species to remain in the area and it can cause changes to the composition of species communities, instability in the trophic organizations, and flux in the complexities of the food web interactions in the long run (Cottingham et al., 2001; Wells et al., 2007; Sodhi et al., 2012; Edwards et al., 2014; Hughes, 2017).

Effects of mining to biodiversity

In 2013, AAM-PHIL conducted a survey for their Environmental Performance Report and Management Program (EPRMP), which included Edera but in a slightly different location. The previous survey has recorded a total of 66 species of terrestrial vertebrates from four sampling sites, of which there were 46 birds, 11 mammals, five amphibians, and four reptiles. Most of the notable species in the EPRMP report were also recorded in the current survey, like the Mindanao Fanged Frog Limnonectes magnus, Mindanao Tree shrew Tupaia everetti Thomas, Yellowish Bulbul Hypsipetes everetti Tweeddale, and Brown Tit-babbler Macronus striaticeps Sharpe. However, the previous survey (EPRMP, 2013) did not record a number of important species that we have recorded in this current survey, like Northern Rufous Hornbill Buceros hydrocorax, Philippine Pygmy Woodpecker Dendrocopos maculatus Scopoli, Mindanao Bullimus Bullimus bagobus Mearns, and Philippine Tarsier Tarsius syrichta, to name a few. These species are endemic, "specialists", and sensitive species, which are highly dependent on their habitat (Odum, 1971). The previous survey (EPRMP, 2013) recorded four reptiles; however, we did not record any reptile species in the mining site. Although, we have recorded a lower number of species in our current survey, with only 33 species compared to the 66 species previously recorded (EPRMP, 2013), we reckon that recording a number of endemic species makes the mining site still habitable, despite the modification that happened in the area. As of the moment, the mining site is in preparation for closure stage and no operations are being performed.

Mining in Edera for nickel and chromite ore is an example of a strip mining or surface mining, where a large tract of land is removed leading to the removal of the entire surface flora to collect the topsoil for mineral processing (Attuquayefio et al., 2017). It is practiced by most mining companies in the entire island (Haribon Foundation, 2004). Surface mining is an invasive method that results to a barren landscape, displacing the terrestrial fauna species naturally living in the area (Hilson, 2002). In addition to the displacement of terrestrial fauna, contamination of water bodies in the mining area and its downstream caused by the heavy sandy ores and high sediment load affects aquatic organisms (Villanueva, 2010; Brosse et al., 2011). It is difficult to say that the absence of several species recorded in the previous survey is an effect of the mining activities from 2013 to present; however, several studies highlighted that surface mining, like the one in Edera, has negative impact on the species richness and abundance of birds (Haribon Foundation, 2004), small mammals (Attuquayefio et al., 2017; Tanalgo et al., 2017), and aquatic animals (Villanueva, 2010; Wantzen and Mol, 2013), which also includes amphibians and reptiles. Surface mining poses a serious threat to forest resources and rich biodiversity (Hilson, 2002; Schueler et al., 2011; Attuquayefio et al., 2017); however, it may not be the top driver of environmental change, but it can exert pressure on biodiversity by altering habitats (Murguia et al., 2016).

Conclusion

The current study showed that despite being heavily modified by illegal logging and mining, a number of endemic and "specialist" species are still thriving. The relatively high endemism record and records of island endemic species coupled with expanding anthropogenic threats makes the Dinagat Islands an important habitat that requires urgent conservation action.

Dinagat Islands was identified as an "extremely and highly-critical terrestrial conservation priority" by the 2001 Philippine Biodiversity Conservation Prioritysetting Program (PBCPP) by the Department of Environment and Natural Resources (DENR) and different conservation groups, such as the Haribon Foundation. Illegal logging and mining are among the main drivers that causes pressure to the biodiversity and ecological stability of the forests in island (Haribon Foundation, 2004). On a large-scale scenario, logging and mining, along with agricultural expansion, causes habitat alterations which decrease the population and species richness of an area, and thus, affecting the available resources (Pimm and Raven, 2000; Sala et al., 2000; Krauss et al., 2010; Cardinale et al., 2012; Attuquayefio et al., 2017). However, the local government is still divided on how to deal with the conflicts on protecting the biodiversity in Dinagat Islands while providing livelihood to the people, especially those who depend largely on logging and mining operations (Caballero, pers. comm.).

For mining companies, one concrete action plan that can be carried out to resolve the problem caused by mining operations to biodiversity is the one stipulated in the Republic Act 7942 (also known as Mining Act of 1995) and further specified in DENR Administrative Order No. 96-40 of 1996 where the mining company is required to have a 10-year post-mining action plan upon closing of the operations in the area. Post-land development activities, such as land restoration, re-seeding, and re-vegetation, have always been suggested by previous studies related to habitat alterations; however, poor monitoring and strategies are among the challenges of this initiative (da Silva Dias et al., 2017).

We recommend for the maximum cooperation between the mining companies and local government unit to follow-up the post-development programs suggested by the mining company in their action plans.

Compared to mining activities, illegal logging could be more difficult to monitor as concessionaires are often difficult to identify and trace. Though there are national policies on managing illegal logging activities (i.e. National Integrated Protected Areas System Act or RA 7586), we suggest to strengthen the community-based (barangay level) initiatives, for example, close monitoring of logging concessions and mandating intensive forest protection, to prevent continuous logging activities.

Intensive surveys in understudied areas, for example, inside and outside the protected areas and other heavily modified areas in Dinagat Islands, is a nextstep forward to take into account of existing wildlife that would improve conservation decisions, planning and management in the island.

Acknowledgements

The authors would like to thank AAM-PHIL Natural Resources Exploration Development Corporation for giving permission to access the mining site and conduct the study; Guntinas Family for assistance while in Dinagat Islands; Center for Research and Development of Adamson University for the financial support; Mr. Krizler Tanalgo for his valuable comments for the improvement of the manuscript; Mr. Rolly Caballero and PENRO-Dinagat Islands for the permits; Manoy Nonito Antoque, Kuya Jerry Cantil, field guides and the rest of the team who helped during the survey; faculty members and laboratory aids of the Biology Department of Adamson University; parents and friends of the students involved in this research; and to the Almighty Father, who provided wisdom, guidance, strength, health and confidence to finish and complete this research. We would also like to extend our gratitude to the peerreviewers who patiently read and commented to improve this manuscript. Finally, we thank Professor Theodore J. Papenfuss for his help with native English editing.

Conflict of interest

The authors declare that there are no conflicting issues related to this research article.

References

AAM–PHIL Natural Resources Exploration and Development Corporation. (2013). Dinagat Chromite–Nickel Project Expansion (Parcel 2B). Environmental Performance Report and Management Program (submitted to Environmental Management Bureau Central Office). Unit 802 Eco Plaza Chino Roces Avenue Extension, Makati City. 420 pp.

- Alcala, A. C. (1986). Guide to Philippine Flora and Fauna, Vol. X, Amphibians and Reptiles. Natural ResourceManagement Center and Ministry of Natural Resources and University of the Philippines, Quezon City, Philippines. 195 pp.
- Alcala, A. C. and Brown, W. C. (1998). *Philippine Amphibians: an Illustrated Field Guide*. Bookmark Press, Makati City, Philippines. 116 pp.
- Ambal, R. G. R., Duya, M. V., Cruz, M. A., Coroza, O. G., Vergara S. G., de Silva, N., Molinyawe, N. and Tabaranza, B. (2012). Key Biodiversity Areas in the Philippines: Priorities for Conservation. *Journal of Threatened Taxa*, 4 (8): 2788–2796. https://doi.org/10.11609/JoTT.o2995.2788-96
- Apan, A., Suarez, L. A., Maraseni, T. and Castillo, J. A. (2017). The rate, extend and spatial predictors of forest loss (2000–2012) in the terrestrial protected areas of the Philippines. *Applied Geology*, 81: 32–42.

https://doi.org/10.1016/j.apgeog.2017.02.007

- Attuquayefio, D. K., Owusu, E. H. and Ofori, B. Y.(2017). Impact of mining and forest regeneration on small mammal biodiversity in the Western Region of Ghana. *Environmental Monitoring Assessment*, 189: 237. https://doi.org/10.1007/s10661-017-5960-0
- Berry, N. J., Phillips, O. L., Lewis, S. L., Hill, J. K., Edwards, D. P., Tawatao, N. B., Ahmad, N., Magintan, D., Khen, C. V., Maryati, M., Ong, R. C. and Hamer, K. C. (2010). The high value of logged tropical forests: lessons from northern Borneo. *Biodiversity and Conservation*, 19: 985–997. https://doi.org/10.1007/s10531-010-9779-z
- Bibby C, Jones M and Marsden S (1998). *Expedition Field Techniques: Bird Surveys*. Royal Geographical Society, London.
- Brosse, S., Grenouillet, G., Gevrey, M., Khazraie, K. and Tudesque, L. (2011). Small–scale gold mining erodes fish assemblage structure in small neotropical streams. *Biodiversity and Conservation*, 20: 1013–1026. https://doi.org/10.1007/s10531-011-0011-6
- Brown, R. M., Leviton, A. E., Smart, U. and Smith, E. N. (2018). A New Species of Long–glanded Coralsnake of the Genus *Calliophis* (Squamata: Elapidae) from Dinagat Islands, with Notes on the Biogeography and Species Diversity of Philippine *Calliophis* and *Hemibungarus*. *Herpetologica*, 74 (1): 89–104.

https://doi.org/10.1655/Herpetologica-D-17-00008

- Caballero, R.B. Technical Assistant, PENRO–Dinagat Island, Dinagat Island, Caraga Region. *pers comm*.
- Cardinale, B. J., Duffy, J. E., Gonzales, A., Hooper, D. U., Perrings, C. and Venail, P. (2012). Biodiversity loss and its impact on humanity. *Nature*, 486 (7401): 59–67. https://doi.org/10.1038/nature11148

- Catibog Sinha, C. and Heaney, L. R. (2006). *Philippine Biodiversity: Principles and Practice*. Quezon City, Philippines. Haribon Foundation. 495 pp.
- Chakravarty, S., Ghosh, S. K., Suresh, C. P., Dey, A. N. and Shukla, G. (2012). Deforestation: Causes, Effects and Control Strategies, Global Perspectives on Sustainable Forest Management, Dr. Clement A. Okia (Ed.). ISBN: 978–953–51–0569–5.
- Corlett R.T. (2019). *The Ecology of Tropical East Asia*. 3rd ed. Oxford University Press: Oxford, United Kingdom. 320 pp.
- Cottingham, K. L., Brown, B. L. and Lennon, J. T. (2001). Biodiversity may regulate the temporal variability of ecological systems. *Ecological Letters*, 4: 72–85. https://doi.org/10.1046/j.1461-0248.2001.00189.x
- De Alban, J., Altamirano, R. A., Batangan, E., Gaerlan, F., Gonzales, M. L., Hilario, M. V. and Narvades, S. (2004). Mts. Kambinliw & Redondo, Loreto, Dinagat Islands, Surigao del Norte: Integrating Forest Conservation with Local Governance: Technical Report. *Haribon Foundation for the Conservation of Natural Resources*. https://doi.org/10.13140/RG.2.1.3044.2725
- de Silva-Dias, A. M., Fonseca, A. and Paglia, A. P. (2017). Biodiversity monitoring in the environmental Impact assessment of mining projects: a (persistent) waste of time and money? *Perspectives in Ecology and Conservation*, 15 (3): 206–208. http://dx.doi.org/10.1016/j.pecon.2017.06.001
- Edwards, D. P., Larsen, T. H., Docherty, T. D. S., Ansell, F. A., Hsu, W. W., Derhe, M A., Hamer, K. C. and Wilcove, D. S.(2010). Degraded lands worth protecting: the biological importance of Southeast Asia's repeatedly logged forests. *Proceedings of the Royal Society B*, 278: 82–90. https://doi.org/10.1098/rspb.2010.1062
- Edwards, D. P., Woodcock, P., Edwards, F. A., Larsen, T. H., Hsu, W. W., Benedick, S. and Wilcove, D. S. (2012). Reduced–impact logging and biodiversity conservation: a case study from Borneo. *Ecological Applications*, 22: 561–571. https://doi.org/10.1890/11-1362.1
- Edwards, D. P., Tobias, J. A., Sheil, D., Meijaard, E. and Laurance, W. F. (2014). Maintaining ecosystem function and services in logged tropical forests. *Trends in Ecology and Evolution*, 29: 511–520. https://doi.org/10.1016/j.tree.2014.07.003
- Forest Management Bureau, (2013). The Philippine Forestry Statistics 2013. Philippines: *Department* of Environment and Natural Resources. Available from: http://forestry.denr.gov.ph/statbook.htm
- Hammer, O., Harper, D. A. T. and Ryan, P. D. (2001). Paleontological Statistics (PAST) software v2.10 package for education and data analysis. https://palaeoelectronica.org/2001_1/past/issue1_01.htm. Accessed on 31 December 2020.

- Heaney, L. R. and Rabor, D. S. (1982). Mammals of Dinagat and Siargao Islands, Philippines. Occasional Papers of the Museum of Zoology. University of Michigan. No. 699.
- Heaney, L. R., Balete, D. S., Dolar, M. L., Alcala, A. C., Dans, A. T. L., Gonzales, P. C., Ingle, N. R., Lepiten, M. V., Oliver, W. L. R., Ong, P. S., Rickeart, E. A., Tabaranza, B. R. and Utzurrum, R. C. B. (1998). A synopsis of the mammalian fauna of the Philippine Islands. *Fieldian Zoology*, *New Series*, 88: 1–61.
- Hill, J. K. and Hamer, K. C. (2004). Determining impacts of habitat modification on diversity of tropical forest fauna: the importance of spatial scale. *Journal of Applied Ecology*, 41: 744–754. https://doi.org/10.1111/j.0021-8901.2004.00926.x
- Hilson, G. (2002). The environmental impact of small–scale gold mining in Ghana: identifying problems and possible solutions. *The Geographical Journal*, 168: 57–72. https://doi.org/10.1111/1475-4959.00038
- Hughes, A. C. 2017. Understanding the drivers of Southeast Asian biodiversity loss. *Ecosphere*, 8 (1): e01624. https://doi.org/10.1002/ecs2.1624
- Ingle, N. R. and Heaney, L. R. (1992). A key to the bats of the Philippine Islands. *Field Museum of Natural History*, 1440: 44 pp.
- IUCN. (2021). The IUCN Red List of Threatened Species. Version 2020-1. https://www.iucnredlist.org. Accessed 17February 2021.
- Kennedy, R. S., Gonzales, P. C., Dickinson, E. C., Miranda Jr., H. C. and Fisher, T. H. (2000). A Guide to the Birds of the Philippines. Oxford University Press. 369 pp.
- Krauss, J., Bommarco, R., Guardiola, M., Heikkinen, R. K., Helm, A., Kuussaari, M. and Pino, J. (2010). Habitat fragmentation causes immediate and time–delayed biodiversity loss at different trophic levels. *Ecology Letters*, 13 (5): 597–605. https://doi.org/10.1111/j.1461-0248.2010.01457.x
- Lasco, R. D., Visco, R. G. and Pulhin, J. M. (2001). Secondary forests in the Philippines: formation and transformation in the 20th century. *Journal of Tropical Forest Science*, 13 (4): 652–670.
- Lillo, E. P., and Fernando, E. S. (2017). Composition and Diversity of Mangrove Species on Dinagat Island, Philippines. *Journal of Wetlands Biodiversity*, 7: 91–108.
- Lillo, E. P., Fernando, E. S. and Lillo, M. J (2019). Plant diversity and structure of forest habitat types on Dinagat Islands, Phillipines. *Journal of Asia–Pacific Biodiversity*, 12: 83–105. https://doi.org/10.1016/j.japb.2018.07.003

- Magurran, A. E. (1988). *Ecological diversity and its measurement*. Princeton University Press: Princeton, New Jersey. 179 pp.
- Mallari, N. A. D., Tabaranza, B. R. and Crosby M. J., (2001). Key Conservation Sites in the Philippines: a Haribon Foundation and Birdlife International Directory of Important Bird Areas. Department of Environment and Natural Resources and Bookmark Inc. Makati City: Bookmark, 485 pp.
- Miranda, M., Burris, P., Bingcang, J. F., Shearman, P., Briones, J. O., La Viña, A. and Menard, S. (2003). *Mining and Critical Ecosystems: Mapping the Risks*. World Resource Institute: Washington, D.C. 72 pp.
- Murguia, D. I., Bringezu, S. and Schaldach, R. (2016). Global diresct pressures on biodiversity by large–scale metal mining: Spatial distribution and implications for conservation. *Journal of Environmental Management*, 180: 409–420.

https://doi.org/10.1016/j.jenvman.2016.05.040

- Nakagawa, M. and Franco, H. E. A. (1995). PGE abundance in ophiolitic rocks and soil from Samar and Dinagat Islands, Philippines. *Journal* of Asian Earth Sciences, GEOSEA 95 Pro Sp.1.
- Odum, E. P. and Barrett, G. W. (1971) *Fundamentals of Ecology*. W.B. Saunders Co., Philadelphia. 574 pp.
- Pimm, S. L. and Raven, P. 2000. Biodiversity: extinction by numbers. *Nature*, 403 (6772): 843–845. https://doi.org/10.1038/35002708
- Řeháková, M., Řehák, V. and Oliver, W. L. R. (2015). Rediscovery of the Dinagat Bushy-tailed Cloud Rat *Crateromys australis* (Musser, Heaney & Rabor, 1985)(Mammalia: Rodentia: Muridae) from Dinagat Islands, Philippines. *Journal of Threatened Taxa*, 7 (8): 7428–7435. https://doi.org/10.11609/JoTT.04226.7428-35
- Ross, C. A. and Lazell, J. (1990). Amphibians and reptiles of Dinagat Siargao Islands, Philippines. *Philippine Journal of Science*, 119 (3): 257–286.
- Sala, O. E., Chapin, F. S., Armesto, J. J., Berlow, E., Bloomfield, J., Dirzo, R. and Kinzig, A. (2000). Global biodiversity scenarios for the year 2100. *Science*, 287 (5459): 1770–1774. https://doi.org/10.1126/science.287.5459.1770

Sanguila, M. B., Cobb, K. A., Siler, C. D., Diesmos, A. C. and Brown, R. M. (2016). The amphibians and reptiles of Mindanao Island, southern Philippines, II: the herpetofauna of northeast Mindanao and adjacent islands. *Zookeys*, 624: 1–132.

https://doi.org/10.3897/zookeys.624.9814

- Schueler, V., Kuemmerle, T. and Schröder. H. (2011). Impacts of surface gold mining on land use systems in Western Ghana. *Ambio*, 40 (5): 528–539. https://doi.org/10.1007/s13280-011-0141-9
- Sodhi, N. S., Posa, M. R. C., Peh, K. S. H., Koh, L. P., Soh, M. C., Lee, T.M. and Brook, B. W. (2012). Land use changes imperil south-east Asian biodiversity: land use intensification effects on agriculture, biodiversity and ecological processes. CRC Press, Boca Raton, Florida, USA.
- Tanalgo, K. C., Cosim, L. F. and Tabora, J. A. G. (2017). A Preliminary study on bats in a Small-scale Mining Site in South central Mindanao, Philippines. *Ecological Questions*, 25: 85–93.

https://doi.org/10.12775/EQ.2017.007

- Tanalgo, K. C., Achondo, M. J. M. M. and Hughes, A. C. (2019). Small Things Matter: The Value of Rapid Biodiversity Surveys to Understanding Local Bird Diversity Patterns in Southcentral Mindanao, Philippines. *Tropical Conservation Science*, 12: 1–10. https://doi.org/10.1177/1940082919869482
- Villanueva, R. J. T. (2010). Adult odonata community in Dinagat Islands, the Philippines: impact of chromium ore mining on density and species composition. *Odonatologica*, 39 (2): 133–140.
- Wantzen, K. M. and Mol, J. H. (2013). Soil erosion from agriculture and mining: a threat to tropical stream ecosystems. *Agriculture*, 3: 660–683. https://doi.org/10.3390/agriculture3040660
- Wells, K., Kalko, E. K. V., Lakim, M. B. and Pfeiffer, M. (2007). Effects of rain forest logging on species richness and assemblage composition of small mammals in Southeast Asia. *Journal of Biogeography*, 34: 1087–1099. https://doi.org/10.1111/j.1365.2600.2006.01677.x

https://doi.org/10.1111/j.1365-2699.2006.01677.x

| | | | | Conservation Status | | - Generalist/ | | General | | Recorded in | |
|----|--|--------------------------------------|-------------------|---------------------|---------------------|-----------------------|---|--|----------------------|--|--|
| No | Species Name | Common Name* | Family | IUCN (2020) | RA 9147 | Specialist Species | Residency Status | Population Status based on IUCN (2020) | Recording Methods | Arayat and/or Edera study area/s | |
| | Amphibians (n=8) | | | | | | | | | | |
| 1 | Platymantis dorsalis (Duméril) | Dumeril's Wrinkled Ground Frog | Ceratobatrachidae | Least Concern | Not Listed | Generalist | Philippine endemic | Decreasing | Opportunistic | Arayat | |
| 2 | Platymantis corrugatus (Duméril) | | Ceratobatrachidae | Least Concern | Not Listed | Generalist | Philippine endemic | Stable | Opportunistic | Arayat | |
| 3 | Limnonectes magnus | Mindanao Fanged Frog | Dicroglossidae | Near-threatened | Near- threatened | Generalist | Greater Mindanao Faunal Region endemic | Decreasing | Opportunistic | Arayat and Edera | |
| 4 | Occidozyga laevis (Günther) | Puddle Frog | Dicroglossidae | Least Concern | Not Listed | Generalist | Resident, but non-endemic | Stable | Opportunistic | Arayat | |
| 5 | Megophrys stejnegeri | Mindanao Horned Frog | Megophryidae | Least Concern | Not Listed | Specialist | Greater Mindanao Faunal Region endemic | Unknown | Opportunistic | Arayat | |
| 6 | (Peters) | Mindanao Sticky Frog | Microhylidae | Least Concern | Not Listed | Specialist | Greater Mindanao Faunal Region endemic | Not Assessed | Opportunistic | Arayat | |
| 7 | Pulchrana grandocula (Taylor) | Big Eyed Frog | Ranidae | Least Concern | Not Listed | Generalist | Philippine endemic | Stable | Opportunistic | Arayat and Edera | |
| 8 | Staurois natator (Günther) | Mindanao Splash Frog | Ranidae | Least Concern | Not Listed | Specialist | Greater Mindanao Faunal Region endemic | Decreasing | Opportunistic | Arayat | |
| | | | | | Rept | iles (n=7) | | | | | |
| 9 | Draco cyanopterus | Mindanao Flying Lizard | Agamidae | Least Concern | Not Listed | Generalist | Greater Mindanao Faunal Region endemic | Increasing | Opportunistic | Arayat | |
| 10 | Calliophis salitan | Dinagat Islands Banded Coralsnake | Elapidae | Not Assessed | Not Listed | Data Deficient | Dinagat Islands endemic | Not Assessed | Opportunistic | Arayat | |
| 11 | <i>Cyrtodactylus mamanwa</i> (Welton et al.) | Philippine Bent-Toed Gecko | Gekkonidae | Least Concern | Not Listed | Generalist | Philippine endemic | Not Assessed | Opportunistic | Arayat | |
| 12 | Tropidophorus davaoensis (Bacon) | Skink | Scincidae | Least Concern | Not Listed | Generalist | Philippine endemic | Decreasing | Pit fall trap | Arayat | |
| 13 | Tropidophorus misaminius (Stejneger) | Skink | Scincidae | Least Concern | Not Listed | Generalist | Philippine endemic | Stable | Opportunistic | Arayat | |
| 14 | Sphenomorphus variegatus | Skink | Scincidae | Not Assessed | Not Listed | Generalist | Resident, but non-endemic | Not Assessed | Pit fall trap | Arayat | |
| 15 | Pinoyscincus jagori jagori (Peters) | Jagor's skink | Scincidae | Least Concern | Not Listed | Generalist | Philippine endemic | Not Assessed | Opportunistic | Arayat | |

Appendix 1: List and information of all species recorded by this study in the two study areas (Mt. Arayat and Edera Mining Site Parcel 2B Pit 9) surveyed in Dinagat Islands, Mindanao, Philippines.

Quibod et al.

Appendix 1: (Continued)

| | endix 1: (Continued | Common Name* | Family | Conservation Status | | a w <i>u</i> | | General | | Recorded in |
|----|--|------------------------------|--------------|---------------------|------------|--|---|--|-----------------------|--|
| No | Species Name | | | IUCN (2020) | RA 9147 | Generalist/ Specialist Species | Residency Status | Population Status based on IUCN (2020) | Recording Methods | Arayat and/or Edera study area/s |
| | | | | | Bird | s (n=35) | | | | |
| 16 | Haliastur indus (Boddaert) | Brahminy Kite | Accipitridae | Least Concern | Not Listed | Generalist | Resident, but non-endemic | Decreasing | Transect | Edera |
| 17 | Todiramphus chloris (Boddaert) | Collared Kingfisher | Alcedinidae | Least Concern | Not Listed | Generalist | Resident, but non-endemic | Decreasing | Transect | Edera |
| 18 | Aerodramus vanikorensis (Quoy and Gaimard) | Island Swiftlet | Apodidae | Least Concern | Not Listed | Generalist | Resident, but non-endemic | Stable | Transect | Edera |
| 19 | Collocalia esculenta | Glossy Swiftlet | Apodidae | Least Concern | Not Listed | Generalist | Resident, but non-endemic | Stable | Transect | Arayat and Edera |
| 20 | Collocalia troglodytes (Gray) | Pygmy Swiftlet | Apodidae | Least Concern | Not Listed | Generalist | Philippine endemic | Decreasing | Transect | Edera |
| 21 | Artamus leucorynchus (Linnaeus) | Woodswallow | Artamidae | Least Concern | Not Listed | Generalist | Resident, but non-endemic | Stable | Transect | Edera |
| 22 | Buceros hydrocorax | Northern Rufous Hornbill | Bucerotidae | Vulnerable | Vulnerable | Specialist | Philippine endemic | Decreasing | Transect | Arayat and Edera |
| 23 | Penelopides affinis | Mindanao Hornbill | Bucerotidae | Endangered | Endangered | Specialist | Greater Mindanao Faunal Region endemic | Decreasing | Transect | Arayat |
| 24 | Rhabdotorrhinus leucocephalus | Writhed Hornbill | Bucerotidae | Near-Threatened | Vulnerable | Specialist | Greater Mindanao Faunal Region endemic | Decreasing | Transect | Arayat |
| 25 | Orthotomus nigriceps (Tweeddale) | Black-headed Tailorbird | Cisticolidae | Least Concern | Not Listed | Specialist | Greater Mindanao Faunal Region endemic | Stable | Mist-net | Arayat |
| 26 | Geopelia striata (Linnaeus) | Zebra Dove | Columbidae | Least Concern | Not Listed | Generalist | Resident, but non-endemic | Stable | Transect | Edera |
| 27 | Treron vernans (Linnaeus) | Pink-necked Green Pigeon | Columbidae | Least Concern | Not Listed | Generalist | Resident, but non-endemic | Stable | Transect | Arayat |
| 28 | Corvus macrorhynchos | Large-billed Crow | Corvidae | Least Concern | Not Listed | Generalist | Resident, but non-endemic | Stable | Transect | Arayat and Edera |
| 29 | Centropus viridis (Scopoli) | Philippine coucal | Cuculidae | Least Concern | Not Listed | Generalist | Philippine endemic | Stable | Transect | Arayat and Edera |
| 30 | Dicaeum austral (Hermann) | Red-keeled Flowerpecker | Dicaeidae | Least Concern | Not Listed | Specialist | Philippine endemic | Stable | Transect | Arayat and Edera |
| 31 | Dicaeum hypoleucum (Sharpe) | Buzzing Flowerpecker | Dicaeidae | Least Concern | Not Listed | Specialist | Philippine endemic | Decreasing | Mist- net/transect | Arayat |
| 32 | Prionochilus olivaceus (Tweeddale) | Olive-backed Flowerpecker | Dicaeidae | Least Concern | Not Listed | Specialist | Philippine endemic | Stable | Mist- net/transect | Arayat and Edera |

Appendix 1: (Continued)

| App | Species Name | Common Name* | Family | Conser Stat | | Generalist/ Specialist Species | Residency Status | General Population Status based on IUCN (2020) | Recording Methods | Recorded in Arayat and/or Edera study area/s |
|-----|---|------------------------------------|---------------|--------------------|------------|--------------------------------------|---|---|-----------------------|---|
| No | | | | IUCN (2020) | RA 9147 | | | | | |
| 33 | Irena cyanogastra (Vigors) | Philippine Fairy- bluebird | Irenidae | Near Threatened | Not Listed | Specialist | Philippine endemic | Decreasing | Mist- net/transect | Arayat |
| 34 | Hypothymis helenae (Steere) | Short-crested Monarch | Monarchidae | Near Threatened | Not Listed | Generalist | Philippine endemic | Decreasing | Transect | Arayat |
| 35 | Ficedula basilanica | Little Slaty Flycatcher | Muscicapidae | Vulnerable | Vulnerable | Specialist | Greater Mindanao Faunal Region endemic | Decreasing | Transect | Arayat |
| 36 | Cyornis ruficauda (Sharpe) | Rufous-headed Jungle Flycatcher | Muscicapidae | Least Concern | Not Listed | Specialist | Resident, but non-endemic | Decreasing | Transect | Arayat |
| 37 | <i>Rhipidura javanica</i> (Sparrman) | Sunda Pied Fantail | Muscicapidae | Least Concern | Not Listed | Generalist | Resident, but non-endemic | Stable | Mist-net | Edera |
| 38 | Saxicola caprata (Linnaeus) | Pied Bush-chat | Muscicapidae | Least Concern | Not Listed | Generalist | Resident, but non-endemic | Stable | Transect | Edera |
| 39 | Cinnyris jugularis (Linnaeus) | Olive-backed Sunbird | Nectariinidae | Least Concern | Not Listed | Generalist | Resident, but non-endemic | Stable | Transect | Arayat and Edera |
| 40 | Leptocoma sperata (Linnaeus) | Purple-throated Sunbird | Nectariinidae | Least Concern | Not Listed | Generalist | Resident, but non-endemic | Stable | Transect | Arayat and Edera |
| 41 | <i>Sittiparus</i> <i>semilarvatus</i> (Salvadori) | White-fronted Tit | Paridae | Near Threatened | Not Listed | Generalist | Philippine endemic | Decreasing | Transect | Edera |
| 42 | Dendrocopos maculatus | Philippine Pygmy Woodpecker | Picidae | Least Concern | Not Listed | Generalist | Philippine endemic | Stable | Transect | Edera |
| 43 | Passer montanus (Linnaeus) | Eurasian Tree Sparrow | Ploceidae | Least Concern | Not Listed | Generalist | Resident, but non-endemic | Decreasing | Transect | Edera |
| 44 | Loriculus philippensis (Müller) | Philippine Hanging Parrot | Psittacidae | Least Concern | Not Listed | Specialist | Philippine endemic | Decreasing | Transect | Arayat |
| 45 | Hypsipetes everetti | Yellowish Bulbul | Pycnonotidae | Least Concern | Not Listed | Specialist | Philippine endemic | Stable | Mist- net/transect | Arayat and Edera |
| 46 | Hypsipetes philippinus (Forster) | Philippine Bulbul | Pycnonotidae | Least Concern | Not Listed | Generalist | Philippine endemic | Stable | Transect | Arayat |
| 47 | Pycnonotus goiavier (Scopoli) | Yellow-vented Bulbul | Pycnonotidae | Least Concern | Not Listed | Generalist | Resident, but non-endemic | Increasing | Mist- net/transect | Edera |
| 48 | Pycnonotus urosticus (Salvadori) | Yellow-wattled Bulbul | Pycnonotidae | Least Concern | Not Listed | Generalist | Philippine endemic | Stable | Mist- net/transect | Arayat and Edera |
| 49 | Sarcops calvus (Linnaeus) | Coleto | Sturnidae | Least Concern | Not Listed | Generalist | Philippine endemic | Unknown | Transect | Arayat |
| 50 | Macronus striaticeps | Brown Tit-babbler | Timaliidae | Least Concern | Not Listed | Generalist | Philippine endemic | Decreasing | Mist- net/transect | Arayat and Edera |

Appendix 1: (Continued)

| No | Species | Common Name* | Family | Conserv State | | Generalist/ Specialist Species | Residency Status | General Population Status based on IUCN (2020) | Recording Methods | Recorded in Arayat and/or Edera study area/s |
|----|--|---|----------------|------------------|------------|--------------------------------------|---|---|----------------------|---|
| | Species Name | | | IUCN (2020) | RA 9147 | | | | | |
| | | | | | Mamm | nals (n=15) | | | | |
| 51 | Podogymura aureospinula | Dinagat Gymnure | Erinaceidae | Endangered | Not Listed | Generalist | Dinagat Endemic | Decreasing | Cage trap | Arayat |
| 52 | Hipposideros diadema (Geoffroy) | Diadem Leaf-nosed Bat | Hipposideridae | Least Concern | Not Listed | Generalist | Resident but non-endemic | Unknown | Mist-net | Arayat |
| 53 | Bullimus bagobus | Mindanao Bullimus | Muridae | Least Concern | Not Listed | Specialist | Philippine Endemic | Stable | Cage trap | Arayat and Edera |
| 54 | Rattus everetti (Günther) | Philippine Forest Rat | Muridae | Least Concern | Not Listed | Generalist | Philippine Endemic | Stable | Cage trap | Arayat |
| 55 | Eonycteris spelaea (Dobson) | Dawn bat | Pteropodidae | Least Concern | Not Listed | Generalist | Resident but non-endemic | Unknown | Mist-net | Arayat |
| 56 | Ptenochirus minor (Yoshiyuki) | Lesser Musky Fruit Bat | Pteropodidae | Least Concern | Not Listed | Specialist | Greater Mindanao Faunal Region endemic | Stable | Mist-net | Arayat |
| 57 | Haplonycteris fischeri (Lawrence) | Philippine Pygmy Fruit Bat | Pteropodidae | Least Concern | Not Listed | Generalist | Philippine Endemic | Stable | Mist-net | Arayat |
| 58 | Ptenochirus jagori (Peters) | Greater Musky Fruit Bat | Pteropodidae | Least Concern | Not Listed | Generalist | Philippine Endemic | Stable | Mist-net | Arayat and Edera |
| 59 | Harpyionycteris whiteheadi (Thomas) | Harpy Fruit Bat | Pteropodidae | Least Concern | Not Listed | Generalist | Philippine Endemic | Stable | Mist-net | Arayat |
| 60 | Macroglossus minimus (Geoffroy) | Dagger-toothed Long- nosed Fruit Bat | Pteropodidae | Least Concern | Not Listed | Generalist | Resident but non-endemic | Stable | Mist-net | Arayat and Edera |
| 61 | Cynopterus brachyotis (Müller) | Lesser Dog-faced Fruit Bat | Pteropodidae | Least Concern | Not Listed | Generalist | Resident but non-endemic | Unknown | Mist-net | Edera |
| 62 | Rousettus amplexicaudatus (Geoffroy) | Geoffroy's Rousette | Pteropodidae | Least Concern | Not Listed | Generalist | Resident but non-endemic | Unknown | Mist-net | Edera |
| 63 | Rhinolophus virgo (Andersen) | Yellow-faced Horseshoe Bat | Rhinolophidae | Least Concern | Not Listed | Generalist | Philippine Endemic | Stable | Mist-net | Arayat |
| 64 | Tarsius syrichta | Philippine Tarsier | Tarsiidae | Near-threatened | Not Listed | Generalist | Philippine Endemic | Decreasing | Mist-net | Arayat and Edera |
| 65 | Tupaia everetti | Mindanao Treeshrew | Tupaiidae | Least Concern | Not Listed | Generalist | Greater Mindanao Faunal Region endemic | Stable | Cage trap | Edera |

* = Common names are provided when available